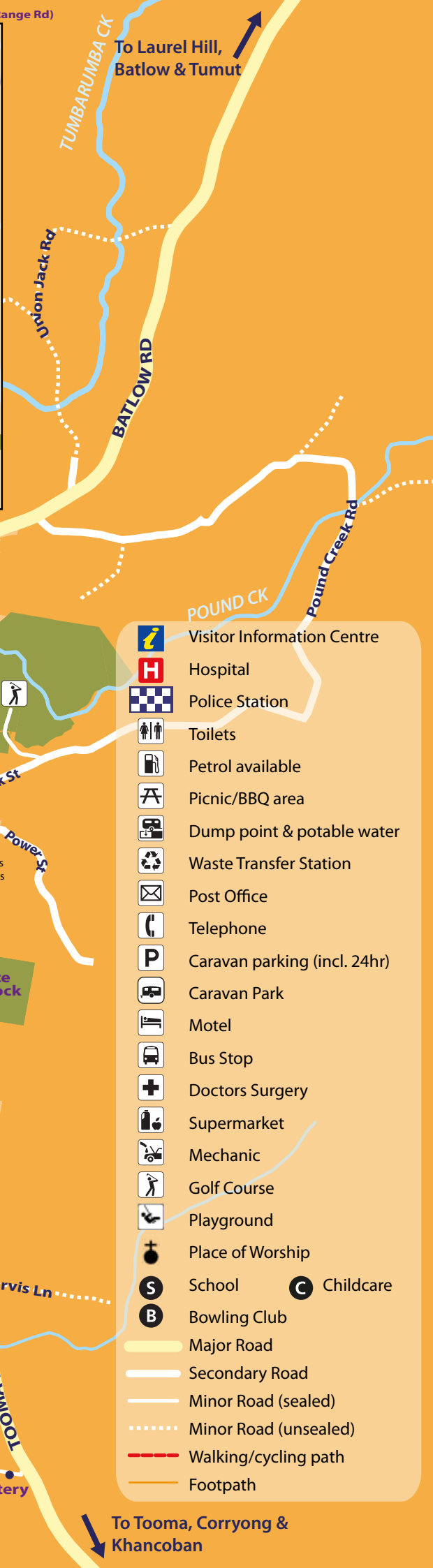































● Johansen's Wines (Black Range Rd)



-  Visitor Information Centre
-  Hospital
-  Police Station
-  Toilets
-  Petrol available
-  Picnic/BBQ area
-  Dump point & potable water
-  Waste Transfer Station
-  Post Office
-  Telephone
-  Caravan parking (incl. 24hr)
-  Caravan Park
-  Motel
-  Bus Stop
-  Doctors Surgery
-  Supermarket
-  Mechanic
-  Golf Course
-  Playground
-  Place of Worship
-  School
-  Childcare
-  Bowling Club
-  Major Road
-  Secondary Road
-  Minor Road (sealed)
-  Minor Road (unsealed)
-  Walking/cycling path
-  Footpath

To Jingellic, Wagga Wagga, Holbrook & Albury

To Laurel Hill, Batlow & Tumut

To Tooma, Corryong & Khancoban